



# Seven walking tours of scenic & historic Esquimalt

These seven tours tell the story of Esquimalt, its history and natural features. They have been assembled into an easy-to-carry booklet and each tour takes about an hour to complete. Be prepared for some short steep climbs in the Highrock Park area—Tours Four and Five.

On these tours you will see ancient shorelines, intriguing trails, Garry oak forests, incredible glimpses into our maritime and military past, heritage homes designed by reknowned architects, and coastal and upland parks that are the envy of the region.

Esquimalt is a compact community, so no matter where you are, you are always close to the transit line, local restaurants and pubs, and other public amenities.

Portions of the tour can be enjoyed on your bicycle, particularly sections which showcase the many heritage homes in the Township.

If you would like to explore Esquimalt's history in more detail, plan to visit Esquimalt Municipal Archives in person or online, or visit the CFB Esquimalt Naval Museum.

### About the author

The Township Walking Tours are conceived and written by Sherri Robinson, a writer, story teller, historian and archivist. A fifth generation Esquimalt resident, she lives with husband Darwin in a 1911 heritage home on historic Old Esquimalt Road.

Sherri is also the author of "Esquimalt Centennial: 1912–2012." This 140-page

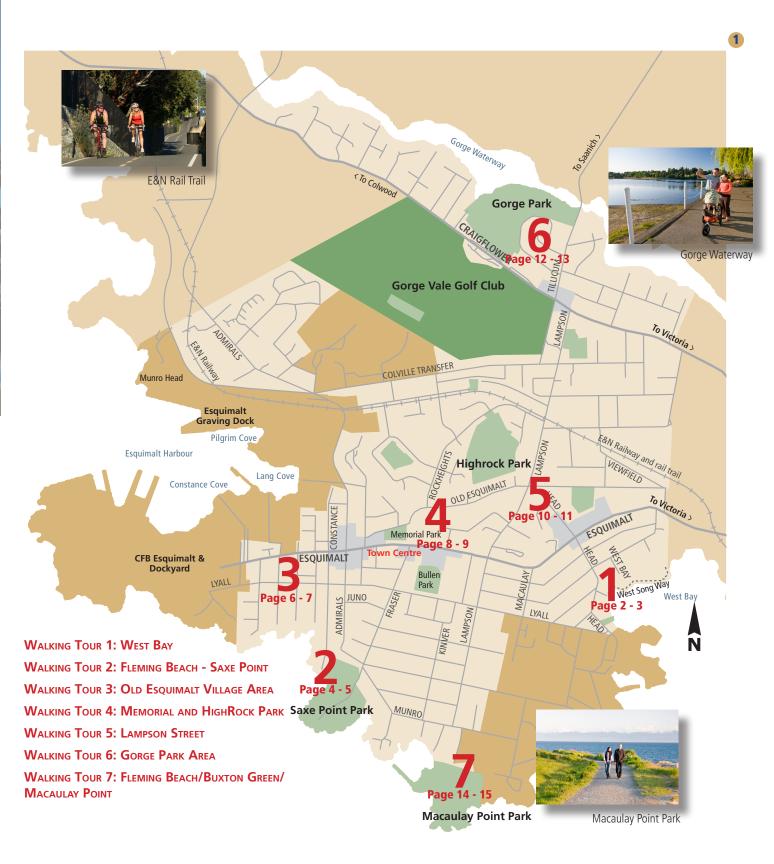
high quality book features historic photos that remind us how

Consimulia Sentennial Sentennial

Esquimalt changed from a wooded hamlet to the thriving community it is today. Available at Municipal Hall and local book stores for \$20 including taxes.

esquimalt.ca/archives





# Walking Tour One

## West Bay Area

1. 820 Dunsmuir Rd. 'Tyn-y-coed' designed by architect John G. Tiarks in the Queen Anne style for Hans Olgilvie Price in 1892. Price, a clerk in the Naval Dockyard, designed the Macaulay Point Golf Links. Designing of the links began in the 1890s with the course ready for play by 1893. When it closed in 1941, it was the oldest golf course in BC.



820 Dunsmuir Road

- 2. At the end of Garrett Place, take the short pathway to the sweeping vistas and viewpoint over the Garry Oak Meadow (the steep stairway leads down to Westsong Way). These 2.4 acres (.9 hectares) of natural habitat were a gift to Esquimalt from Mandalay Development Limited, who built Swallow's Landing. The Nature Conservancy of Canada manages these meadowlands.
- **3**. Westsong Way was built as a joint project by the Provincial Capital Commission, the City of Victoria and the Township of Esquimalt. Completed in 1980, this beautiful seaside walkway offers spectacular views of the harbour.
- 4. 507 Head St., called "the Big House," was built by shipwright Alexander Watson for Captain Victor Jacobson in 1893 as a wedding gift for his wife Minnie. Described as in the Italianate style (or "Steamboat Gothic," plans for the house came from Victorian Architecture, a house pattern book, by Bicknell and Comstock. The Captain made his fortune in the sealing industry. For many years the Jacobson family home was the sternwheeler Distributor tied up alongside the Captain's wharf in West Bay.

- **5**. Captain Jacobson Park was officially named and dedicated in 1998. The site, originally the estuary for a small stream, was filled in during the 1950s.
- 6. Entrance to West Bay and Hidden Harbour Marina. Check at either one for availability of ferries, kayak rentals or water taxis.
- 7. Selected in December 1887 as permanent barracks, Work Point is one of our oldest landmarks. Canada took complete control of the barracks after British Imperial Troops left in 1906. The barracks are now part of CFB Esquimalt.
- 8. Paradise Street in the early 1900s, part of Mrs. Bridget Potts' dairy farm, was probably named by Captain Jacobson as a reminder that the sailing vessel Casco, owned by the Victoria Sealing Company, was chartered by author Robert Louis Stevenson in 1888 and while cruising in the South Pacific (paradise) he wrote In The South Seas, published in 1889.
- **9**. 901 Wollaston St., 'Seascape' was designed by architect John C.M. Keith for eccentric philanthropist John Dean in 1923. Dean resided here until his death in 1943. John Dean Park on Mt. Newton was developed from 22 acres Dean donated to the Municipality of North Saanich. He served as Councillor (1900) and Mayor (1903) of Rossland, BC. Esquimalt children remember him putting the first 25 children to arrive at his door on New Year's Day on a payroll of 25 cents per month for the year. Those arriving later received \$2 on their birthday, a nice sum in those days! To learn more about John Dean read Blessings in Plenty or Sacred Heart by local author Jarrett Teague.
- 10. 856 Wollaston St. was built by Herbert Frederick Bourne, the Township's second engineer. A third storey was gained when the



507 Head Street

Mansard roof was raised in the 1990s. The Waddington family resided in the house for many years. Frederick Waddington, a manual training instructor at Lampson Street School, also organized the school choir that placed first in many local music festivals.



851 Wollaston Street

**11.** 851 Wollaston St., designed by architect Francis Mawson Rattenbury. His more notable commissions are the Provincial Legislature Buildings and the Empress Hotel. The house, an eclectic combination of Chalet, Tudor Revival and Queen Anne style was built in 1908 for Arthur and Amy Coles. From 1916-1919, Arthur Coles was reeve (Mayor) of Esquimalt. The house, restored by Bill and Debrah Patterson, was designated heritage in 1994.

**12.** 812 Dunsmuir Rd., built on land originally owned by Henry Mansell, a Victoria boot maker, was the family home for a member of the pioneer Wolfenden family. Arthur Richard and Ethel Wolfenden resided here until their new home at 622 Head Street was completed in 1910. Wolfenden began work in the Bank of British North America before moving on to the BC Land and Investment Agency where he worked for 45 years.



**Westsong Way** 



# Walking Tour Two

## Fleming Beach - Saxe Point

- 1. Fleming Beach, named for Harold and Edgar Fleming, well-known photographers, who arrived in Victoria in the 1880s from London, England. They built their house "Viewfield" near the beach. It was the first house in the area to have a telephone installed. Edgar was primarily a portrait photographer. In July 1896 he joined an expedition exploring Vancouver Island led by Rev. William Washington Bolton (see Tour 3) and John William Laing. The Fleming Bros. studio was located at 1014 Government street.
- **2.** Walk past the Esquimalt Anglers' Club House and the rock climbing wall out to Buxton Green named to honour the family of Percival (Tich) and Phoebe Buxton and their 14 children. Tich and eight sons served in the Canadian Army. Buxton Green was dedicated as park in 1983.
- Walk out to Macaulay Point, named for Donald Macaulay, bailiff (manager) of Viewfield farm, one of four farms established in the Esquimalt District by the Puget Sound Agricultural Company, a subsidiary of the Hudson's Bay Company. This land is owned by the Government of Canada and leased by the Township of Esquimalt. Explore old Fort Macaulay.
- First earthwork battery. See Tour 7.
- **3**. Plaskett Place (formerly Armit Road) where astronomer Dr. John Stanley Plaskett built his home in 1926. He helped design and build instruments for the Dominion Observatory on Little Saanich Mountain, including the 72" telescope that was when completed in 1918 the largest in the world. In 1984 Minor Planet No. 2905 was named Plaskett in honour of Dr. Plaskett and his son, Harry H. Plaskett, also an astronomer.



**Work Point Barracks** 



**4**. 1179 Munro St., a dignified Beaux Arts style house called "Stonehenge," designed in 1909 by architect P. Leonard James, was designated heritage in 1998. James, in partnership with Francis Mawson Rattenbury, designed the Crystal Garden (now Victoria Conference Centre), once the largest saltwater swimming pool in the British Empire. James supervised construction of the first wartime housing contract in Esquimalt, three hundred houses in the Colville Road area.



1179 Munro Street

5. Saxe Point Park on Cape Saxe, named by Lt. Commander James Wood, a member of the crew of HMS Pandora, who surveyed the area in 1849. The name Saxe is part of the title of HRH Queen Victoria's husband



Saxe Point Park

and consort, Prince Albert of Saxe-Coburg-Gotha. The waters around Saxe Point are considered to be some of the best in the area for scuba diving.

- **6**. When leaving the park, walk north on Fraser to Greenwood Avenue or Bewdley Avenue. Residential lots of one acre were created here in the Viewfield Farm "Estate" and sold by the Hudson's Bay Company in February 1913. Buyers camped out overnight and sales of \$160,000 were realized during the first two hours on the first day. Councillor George Mathews paid \$8600 (highest price) for property at the corner of Wychbury Avenue and Lampson Street (**7**). This area was once known as the Lake District of Esquimalt.
- **8**. "Keyton" 1110 Greenwood Ave., built in 1913 for Richard Orchard. For a number of years it was home for Constable William J. Parry, RCMP who joined the force in June 1935. In 1943 he was one of the crew of RCMP vessel *St. Roch* to receive the Polar Medal given to "those who render extraordinary services in the Polar Regions and Canada's north. *St. Roch*, a wooden schooner, was the first ship to completely navigate North America.
- **9**. "Rosemead", 429 Lampson St., a Tudor Revival style home designed by architect Samuel Maclure, built in 1908 for T. Harry Slater an early realtor and developer. Maclure designed Hatley Castle, now part of Royal Roads University in Colwood. Despite the many additions and alterations, it was given heritage designation in November 2013. Formerly the Old England Inn (established by Sam and Rosina Lane in 1948), it is now known as the English Inn.

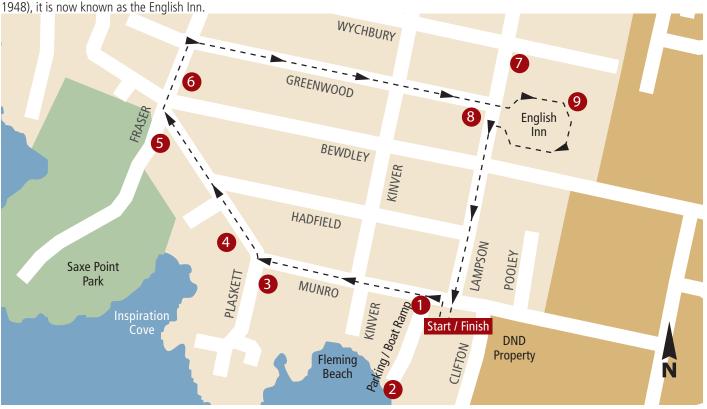


**English Inn** 

# Further discovery

For more information about earlier photographers read <u>Camera Workers</u>, BC Photographers Directory 1858-1900 by David Mattison.

To learn more about P. Leonard James read <u>The Life and Times of Victoria</u>
<u>Architect P. Leonard James</u> written by his daughter Rosemary James Cross.



# Walking Tour Three

### Old Esquimalt Village Area

- 1. Founded with the support of crew members of HMCS *Rainbow*, Esquimalt United Church was called the Esquimalt Naval and Military Methodist Church until 1925 when the congregation joined the newly formed United Church of Canada. It was designed by American architects Emanuel J. Bresemann and Eugene Durfee. The cornerstone was laid by Miss Sarah Spencer, on September 11, 1913. In the 1950s the name changed to The Esquimalt United Church.
- **2**. "Selwyn," at 1253 Lyall street was built about 1910 by Charles Jordan in the Queen Anne Cottage style. It was the home of



**Commander Bourke** 

Commander Rowland Bourke, VC, DSO, Legion of Merit and Croix de Guerre, who received the Victoria Cross for valour at Zeebrugge-Ostend during World War One. He was instrumental in the formation of the Fishermen's Volunteer Reserve organized just before the Second World War.

**3**. St. Paul's historic Naval and Garrison Church was built in 1866 at the foot of Signal Hill. Architect Thomas Trounce supervised construction. Designated

heritage in 1999, it is a fine example of Gothic Vernacular and one of the oldest buildings in Esquimalt. In 1904 the church was taken apart, moved to this site and reconstructed under the supervision of architect Thomas Woodgate. Major George F. Foster donated the land.

- Interesting artifacts and memorials include the laid-up colours of the Royal Canadian Navy, the Canadian Merchant Marines, the Old Contemptibles and the Burma Star. The memorial windows were unveiled during the Royal Canadian Navy Centennial (1910-2010) were designed by Mercer & Schaefer Glass Studios. The
  - Memorial Window Project committee was chaired by Rear-Admiral (Ret.'d) William (Bill) Hughes, CD.
- The pipe organ, built in 1891 by Peter Conacher Company Ltd. of Huddersfield, England, was purchased in 1912 from the Old Iron Church (St. John the Divine) and installed in 1913. Crew members of HMS Shearwater helped raise the funds.



- In 2006 the organ received heritage designation from the Royal Canadian College of Organists.
- **4**. "Devon Cottage," the Regency Style house at 1388 Esquimalt Rd., off St Paul's Place, was built by John Day, owner of the Esquimalt Hotel in the Old Esquimalt Village (now HMC Dockyard). Later, under the proprietorship of the Brunsdon family, the hotel was known as "The Bucket of Blood." Arthur Lockley, a former reeve of Esquimalt, lived here until his death in the rose garden in 1944. The house was restored by Walter Sharpe and designated heritage in 2000.
- **5**. "Glenday," at 1382 Esquimalt also in the Regency Style was built in 1901 for Jessie Price Day, John's first wife. In 1919 the second story and the bow-front window were added.
- **6**. 619 Nelson St. was built between 1897-1898 by Charles Jordan who moved to BC in 1892. A brickmaker by trade, he was employed as a fireman in the dockyard for a number of years.
- **7**. 616 Constance Ave., built on property subdivided off Charles Jordan's property, owned for a number of years by Elizabeth Toward as investment property. Elizabeth worked for BC Phone Company, and lived with her husband George, a carpenter, on Olive Street in Victoria.
- **8**. 622 Constance Ave., built for Robert Henry Nunn who also built 620 Constance Ave. Nunn came to Esquimalt with the Royal Marines retiring here after twenty-one years service. He also served with British forces in Egypt. Nunn was a special constable and the first poundkeeper for the Township. He carried out his duties on horseback.
- **9**. 638 Constance Ave., built about 1910 for Frederick and Alma Avon Neild Luscombe. Fred worked at Yarrows, the Dockyard and with BC Electric Railway. The family was connected with the property from 1907 to 1980.

#### What's in a name?

**Constance Avenue** is named for HMS Constance, the first warship to drop anchor in Esquimalt Harbour.

**Nelson Street** is named for Viscount Horatio Nelson, Vice-Admiral of the White, HMS Victory, who defeated the French at the Battle of Trafalgar, October 21, 1805.

**Sturdee Street** is named after Admiral Sturdee; Foster Street for Major George Foster Foster, Esquimalt District Member of the House of Assembly for Vancouver Island in 1860.

**Grafton Street** is named after HMS Grafton, the last flagship (1903) on the Pacific Coast.



Robert Henry Nunn, Special Constable.

**10**. "Ervyger," 649 Admirals Rd., built in 1908 for Rev. William Washington Bolton and his wife Agnes Jane Bushby. Rev. Bolton founded the University School for Boys (now St. Michael's University School). The house foundation and first storey are cement brick, scored to look like masonry. Architect Peter Cotton lived in the house from 1969 to 1980. Despite the recommendation of the building inspector



649 Admirals Road

in 1970 to demolish the house, Cotton renovated it! In 1996 Bill and Debrah Patterson restored, then adapted the house for new use. It was designated heritage in 1996.



# Walking Tour Four

## Memorial & Highrock Parks

- **1**.Esquimalt Municipal Hall, designed by architect Vic Davies opened in 2003. The Esquimalt Branch of the Greater Victoria Public library is located on the bottom floor.
- 2. Memorial Park, created through the efforts of the Esquimalt Chapter of Independent Order of the Daughters of the Empire (IODE) and the Wardens of St. Paul's Church under the direction of Rev. Canon Harry Stocken. Dedication of this most significant and important historical landmark designed by architect Hubert Savage took place September 27,1927.
- The Esquimalt Millennium time capsule was buried beneath Legion Way July 1, 2001. In 1995 Memorial Park became the first parcel of public land to receive heritage designation.
- World War One German field guns were received as war prize in 1921. The guns were declared Memorial by municipal bylaw in 1941, saving them from becoming scrap metal. Both guns were captured by the 2nd Canadian Mounted Rifles: one at Vimy in 1917, and one at Cambrai in 1918.
- The Children's Memorial Playground, begun in 1924 under the direction of the Municipal Engineer Herbert Bourne, CE, has seen many changes over the years. It officially opened July 1, 1927.
- HMCS Esquimalt Memorial, relocated to Memorial Park from
  Town Square in 2017, is dedicated to the memory of sailors who
  lost their lives when Esquimalt was torpedoed and sunk in the
  approaches to Halifax Harbour April 16, 1945. She was the last
  Canadian warship lost during the Second World War.
- In 1858, to the west of the park, the first mission church in BC,
   St. Joseph's Mission, was built by the Oblates of Mary immaculate (OMI), later known as St. Charles Mission after Father Charles Pandosy. The civic address today is 1230 Esquimalt Rd.
- The small cement survey post marks the boundary line between the suburban lots, Viewfield Farm and Constance Cove Farm.
   Joseph Despard Pemberton, surveyor for the Hudson's Bay Company, began surveying Esquimalt in 1851.
- Hudson's Bay Company survey marker, unveiled November 14, 1996 by Adele Matte, a member of the pioneer Sinnott family who was manager of the HBC store, Victoria.

- **3.** Historic Old Esquimalt Rd., the oldest planned road in the west (see Tour #5) was designated a heritage road in 2014.
- 1214, 1218, 1221 Old Esquimalt Rd., designed in the 1940s by Arthur H.F. Stelck, a well known hardware merchant whose stores were located at 1237 Esquimalt Rd. and 2680 Quadra St. 1221, a one-storey, seven room dwelling was built in 1945 at a cost of \$4950. It was designated heritage in 1994.
- "Longstone," 1211 Old Esquimalt Rd., a half-timbered Tudor Revival style home, built about 1909 for Colonel John A. Hall, a chemist by profession and a founding partner in the Victoria Chemical Company. Architect Samuel Maclure may have designed the house. No plans exist. Col. Hall began his military career in the 5th (BC) Field Artillery Regiment and was in command when the British Army left in 1906. In 1908 he helped organize the 88th Fusiliers. In 1913, in command of the Civil Aid Forces, he took troops to Nanaimo to control striking coal miners at the Dunsmuir Mines.
- "Lyndhurst," 706 Warder Place, designed by architect Thomas
  Hooper was built for Percival Redout Brown in 1913. Robert
  Pooley, conservative MLA for Esquimalt (1912-1937), Attorney
  General (1928-1933), purchased the house in 1928. The house
  has changed hands many times. Esquimalt residents still call it the
  "Pooley House." It was designated heritage in 1985.
- 1165 Old Esquimalt Rd., begun in 1911 and completed in 1912 when the permit to build was taken out. Owner Ralph Stephens was a Master Machinist with Yarrows Shipyard who came from the USA in 1893 to work in the Bullen Shipyards and stayed on when Sir Alfred Yarrow purchased the yard in 1914. Construction cost of this Arts and Craft Chalet style house was \$7,000, \$1000 of which paid for the hot water heating system. The house is similar in design to 1010 Arcadia St. (see Tour #6).
- 4. Cairn Park, at 232 feet, the highest point in Esquimalt, has a 360 degree view. The stone cairn and directional dais was designed by municipal engineer, John Graeme, and dedicated in 1962



1165 Esquimalt Road

during the Township's Golden Jubilee year. The path along the old HBC survey line was the original border between Puget Sound Agricultural Farm, Viewfield and Constance Cove.

- **5**. Lampson Street School began as a four-room brick building constructed in 1903. Architect William Ridgeway Wilson was hired to supervise construction. In 1909, the building was over crowded and plans were put in place to add a second story. Architect Maxwell Muir was hired to prepare the design. When the 1903 walls proved unsafe, the building was torn down. The contract to build a new eight-room school was awarded to Thomas Ashe.
- 1913 plans of architect W. Ridgeway Wilson were selected for two new wings and an addition. The school reopened April 9, 1914.
   It closed in 1976, received heritage designation in 1990 and reopened in 1993 after being completely restored by the Greater Victoria School District. Architect and Engineer Paul Smith, UE, supervised the work. It closed again as a public school in 2007 and since 2012 has been used by L'école Victor-Brodeur.
- **6**. Phil Ross Park, named to honour United Church Minister Rev. Philip Ross (1917-1991), Esquimalt councillor from 1983 to 1990.
- **7**. Fernhill Road, named after "Fernhill," the home of pioneers Charles and Elizabeth Fisher Pooley, located on 26 acres in the area now known as Norma Court.



#### **Lampson Street School**

 615 Fernhill Rd., home of Gervas and Amy Wake. Their daughter Nursing Sister Gladys Wake, joined the Canadian Expeditionary Force in 1914 while living in England. She served in hospitals in France and Salonica. A few days after her arrival, the hospital was levelled during a two-hour German bombing raid. Gladys sustained multiple wounds and died from her injuries May 21, 1918. In 1998 the BC Geographical Names Office named a mountain in the Coast Mountains northwest of Pemberton, BC, Mount Gladys Maude Mary Wake, in her honour.



# Walking Tour Five

## Lampson Street - Highrock Park

- **1**. Memorial unveiled in August 2014 in memory of Lampson Street School students killed in action during World War One. The elm trees around the perimeter of the schoolyard, along Lampson street and Old Esquimalt Road were planted as memorial trees in 1917.
- 2. Lampson Street Heritage Homes.
- "Brierly," 948 Old Esquimalt Rd, built about 1904/05 for Richard Jones, Inland Revenue Collector. In 1915 Norman Yarrow, son of Sir Alfred Yarrow, purchased the house and renamed it "Fairmont." Sir Alfred purchased the BC Marine Railway Company in 1914 renaming it Yarrows Limited. Norman managed the shipyard for 32-years. It is thought architect Samuel Maclure designed the house. Alterations and additions were designed by him in 1917.
- 721 Lampson St., built in 1913 by Philip Austin as a wedding present for his bride Dorothy Leeming. Austin, an Esquimalt Councillor (1916), served as the Acting Consul for the French Consulate for many years.
- 727 Lampson St., built in 1893 by Henry Nixon and sold to Leonard and Charlotte Leigh. Leigh, an undertaker by profession, came to Canada from the USA in 1887. Their son, Leonard Jr., was a founding partner of Leigh and Cuthbertson Confectionery in Vancouver. The house, one of the oldest in Esquimalt, was designated heritage in 1990.
- 729 Lampson St. also built by Henry Nixon. Leonard and Charlotte Liegh moved into the larger home, remaining there until 1913 when they sold to Rev. Canon Harry Stocken. Rev. Stocken developed a written language for the Blackfoot Indians and printed Bibles for them on a printing press in the basement. Rev. Stocken was instrumental in having Memorial Park created.
- "Owee-Kay-No," 733 Lampson St., built in 1908 by George Munro. Sold in 1911 to George Simpson. He was the great grandson of Sir George Simpson, Governor of the Hudson's Bay Company for 40 years. His wife Lillian was the daughter of the founder of the Gurd Ginger-Ale Company. The house name honours the people from Kwa-Kwa-Me on Schooner's Passage, killed in the 1848 massacre. The name was inscribed on wrought iron gates that formed part of the stone fence made from rock that Lillian had blasted out from under the house one summer while George was at River's Inlet Cannery. Part of "Firgrove," the

- property is owned and managed by the Capital Region Housng Corporation.
- **3**. Cairn Park (see Tour 4). Veterans Cemetery National Historic Site, called "God's Acre," can be seen to the west. Access to the cemetery is off Colville Rd. The cemetery is open daily for visitors.
- **4**. Old Esquimalt Rd., designated a heritage road in 2014, is the oldest planned road in the west. It was built in 1852 by sailors from

HMS *Thetis* supervised by Lt. John Moresby, RN. The ship's captain, Augustus Leopold Kuper and Moresby both had Islands named for them. Kuper Island was renamed Penelakut Island in 2010 to reflect its First Nations history.

• 1147 Old Esquimalt Rd. was owned by Frederick Moore who partnered with John Albert Hall to establish the Victoria Chemical Company. Another interesting resident was William Hastie Cochrane, a well-



View from Cairn Park

known sportsman, weaver and poet. His family owned one of the largest woolen manufacturing plants in Scotland. He created a BC tartan in 1937 he registered in Ottawa but it was not accepted by officials in Scotland. He was a veteran of the Boer War.

- 1154 Old Esquimalt Rd., designed by the Township's second engineer, Herbert Frederick Bourne in 1938, was home for Arthur G. Patton and his wife Myra. A solicitor for the City of Victoria, he was connected to the Joker's Club, a popular Victoria establishment in the 1930s and 40s. She was the daughter of veteran printer Frederick Shakespeare and granddaughter of Noah Shakespeare, Victoria postmaster (1888).
- 1158 Old Esquimalt Rd. was built by teacher Alex Hutchinson and his wife Olive Severs in 1939. Hutchinson attended the school for 10-years and taught there for 45-years. His family emmigrated from England in 1908 and lived for a few years at 615 Fernhill road, the home of his Aunt, Mary Hunt.
- **5**. Fernhill Road named for "Fernhill," (see Tour 9) the residence

of Charles E. and Elizabeth Fisher Pooley. Their 22-room house was demolished after a fire in 1932. Charles Pooley was a travelling companion of Chief Justice Sir Matthew Baillie Begbie (1819-1894) who trained him in law. Pooley, registrar of the courts for twelve-years, was called to the bar in 1877. He represented Esquimalt in the provincial legislature for twenty-four years. Elizabeth Pooley laid the cornerstone of St. Paul's Church at its present location in 1904.



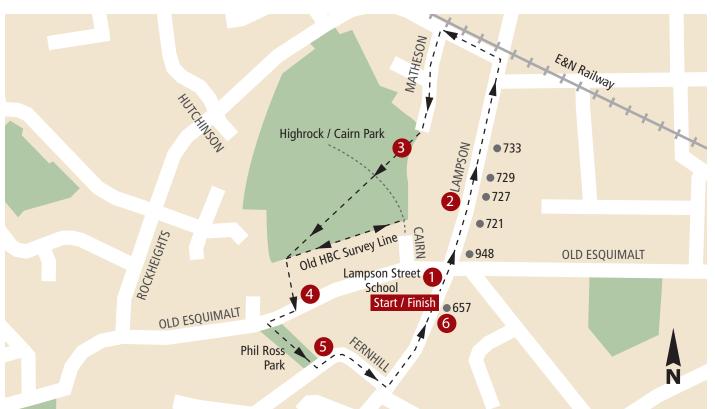
Fernhill

Pooley was involved in the Colonist Printing and Publishing Company and the Esquimalt Waterworks Company.

**6**. "Windford," 657 Lampson St., designed by architect John Gerhard Tiarks in 1894. The first resident, Robert Milne Jeffrey, was a cashier for the Esquimalt & Nanaimo Railway. He and his wife Mary immigrated to Canada in 1887 settling in the Cowichan Valley where he worked as a miner. Before joining the railway he was an accountant/bookkeeper/cashier for R.P. Rithet, Dunsmuir & Sons and the John Parker Butcher Shop. Completely restored in 1983 it was the first house in Esquimalt to receive heritage designation.



657 Lampson Street





# Walking Tour Six

## Gorge Park Area

Begin the walk at Esquimalt Gorge Park on Tillicum Road. This road takes its name from the Indian greeting "Klahowya Tilikum" meaning "How do you do friend." *Tilikum* was the name of the small boat, essentially an Indian dugout that Captain John C. Voss left Victoria aboard in 1901 on his historic three-year, 40,000 mile journey to England. Tilikum was restored by Captain Victor Jacobson in the 1940s.

The Gorge Bridge has undergone many changes since the original 1848 single log crossing. The present bridge is the sixth design.

#### 1. Visiting Gorge Park

- First Nations used the Gorge waterway as a traditional food-gathering place. The B. C. Electric Railway Company purchased the land from the Hudson's Bay Company in 1904 and opened its amusement park on July 26, 1905. From the day the park opened it was the gathering place for Greater Victoria residents. May 24th, Queen Victoria's birthday, was set aside for the annual Gorge Regatta with canoe races and marathon swims.
- In 1907, Takata
   Gardens opened.
   Yoshitaro Kishida,
   Takata's partner,
   brought his father
   Isaburo Kishida
   to Esquimalt from
   Yokohama, Japan to design the gardens.



Japanese Tea House

Kishida also designed the Japanese Gardens at Hatley Park and Butchart Gardens. The one-acre Takata Gardens had many trees and shrubs imported from Japan and was highly respected for its authenticity and beauty.

- The Tea Gardens were open until the beginning of the Second World War when the Takata family was relocated, along with other Japanese families, to the interior of the province. Sadly, the Tea Gardens closed and the grounds were neglected and vandalized.
- Enjoy the beautifully restored Japanese style garden to the south
  of the walkway. Look closely; some of the original plantings can
  be seen. Exit the park via the wooden footbridge or explore the
  paths alongside the newly reclaimed Gorge Creek. This \$1.3

## Further discovery

For local First Nations history, read <u>Songhees Pictorial</u> by Grant Keddie, Curator of Archaeology, Royal British Columbia Museum.

For history of the waterway and park read <u>The Gorge of Summers Gone</u> by Dennis Minaker or <u>Esquimalt Japanese Garden Past and Present</u> by Gordon and Ann-Lee Switzer.

million dollar project (2009) set the standard for environmental leadership.

- 2. The wooden footbridge takes you to Sioux Place.
- **3**. Gorge Vale Golf course, a nine-hole course, designed by A. Vernon McCann, architect of many golf courses in the Pacific Northwest, officially opened November 1, 1930. Between 1934 and 1935, it was enlarged to 18 holes. Final ownership of the property came about in 1950 when the land purchase deal with the Hudson's Bay Company was completed.
- A unique feature of Gorge Vale is Veterans Cemetery, called "God's Acre," located in the centre of the course. This National Historic Site can be reached by Colville Road. It is open daily and is a wonderful place to visit.

#### 4. Craigflower Road Heritage Homes

- 935 Craigflower Rd., "Clifton Cottage," completed in 1912 for Bateman and Adelaide Hutchinson on property subdivided from 839. He was a surveyor with Gore and McGregor Ltd. Well known Esquimalt residents Edgar, a clerk with Pemberton and Son and his wife Edith Rossiter lived here in the 1920s.
- 927 Craigflower Rd., completed in 1912 for Ann Russell who made history in 1892 in a very famous and controversial divorce case. In 2010 the house was given a heritage Certificate of Recognition.
- 876 Craigflower Rd., built in 1911 for Dr. Hugh Campbell.
   Later home of Harriet and James Elrick, Reeve (Mayor) of
   Esquimalt from 1927 to 1931. Elrick came to Esquimalt in 1910
   from Aberdeenshire, Scotland. Elrick Place in the Rockheights
   subdivision is named for him.
- 839 Craigflower Rd., built in 1910 by Frederick Quarmby, an
  Esquimalt Councillor (1915), on land originally owned by Jessie
  Clay who with her husband Arthur established Clay's Bakery (later
  The Nutshell) on Fort street in Victoria. The house was completely
  rebuilt after a major fire in 2006.

- **5.** 1010 Arcadia St., built about 1914 for Bodo and Fernadine Theodora Herberta Maria Von Alvensleben. Von Alvensleben and his brother were early realtors and investors in the Victoria area. During WWI, there was great concern that German spies were residing in the house. Visit the Esquimalt Archives to learn more about this story!
- **6**. 934 Selkirk Ave., completed in 1914 by contractor George Young for George E. Moore, a clerk in the Customs Parcel Post Department. A ten-room house, the cost of construction was \$7500. The original property owner was Ralph Randall of the B.C. Hardware Co. Ltd.

### What's in a name?

Selkirk Avenue was named after the Earl of Selkirk who actively promoted immigration to the Red River Settlement near Winnipeg, Manitoba.

Uganda Street was renamed in 1946 to honour HMCS Uganda launched 7 August 1941 at Newcastle-on-Tyne and outfitted by the Government of Uganda at a cost of 10,000 pounds.

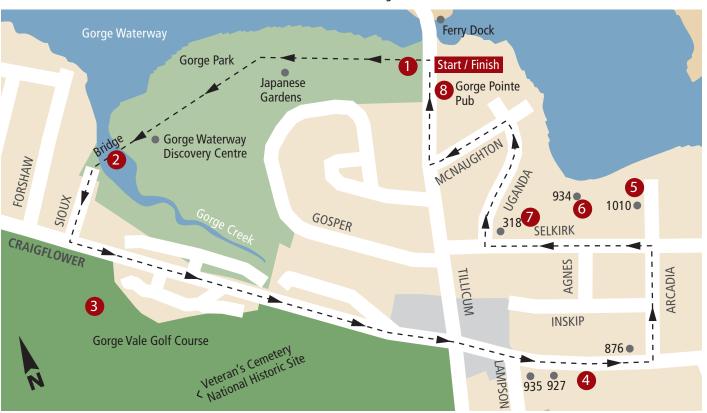
Sioux Place, named for HMCS Sioux, a Royal Canadian Navy "V" Class Destroyer of Second World War and Korean War fame.

McNaughton Street named for Major-General A.G.L. McNaughton, Chief of General Staff, Canadian Army, 1929 to 1935.

- **7**. 318 Uganda St., an Art Deco style home, built in 1947 for Herbert. E. Stocks, proprietor of the Gorge Auto Camp on West Gorge road.
- **8**. Gorge Pointe Pub. The pub closed in 2021 but was a favourite plase to go for refreshments and a rest. The site has a long history of pubs and hotels. The first Gorge Hotel was opened in 1874 and another version was built in 1924, with a beer parlour added in 1938.



318 Uganda Street



# Walking Tour Seven

## Fleming Beach - Buxton Green - Macaulay Point

**Visiting Fleming Beach, Buxon Green and Macaulay Point.**For a detailed description of Fleming Beach and Macaulay Point, see Tour 2.

According to Grant Keddie, Archaeology Curator, RBCM, "the Macaulay Point area was known by the Songhees as a place where people fished with a reef net before the coming of the Europeans." Fishermen still gather here. The Esquimalt Anglers' Association (established 1952) built the boat-ramp, launching facility and Anglers' clubhouse (called the Fish Shack).

Buxton Green was built over one of the first natural salt water swimming pools in the Greater Victoria area by members of the Canadian Army stationed at Work Point Barracks during World War Two built the pool. The Anglers' Association worked with the Esquimalt Parks and Recreation Commission to develop Buxton Green. Members donated in excess of \$80,000 and countless hours of volunteer labour towards the completion of this project. Buxton Green formally opened in October 1983.

Buxton Green was named to honour Percival (Tich) and Phoebe Buxton and their fourteen children.



The Buxton Family


Between June 10 and August 30, 1878, Finlayson Pont, Macaulay Point and Brothers Island Battery were completed. The first battery was completed before construction began on the second to insure the coast was defended in case of a Russian attack, thought imminent during the Russo-Turkish War. Thankfully the attack never materialized.

The guns were fired for the first time July 29, 1878 to mark the opening of the 3rd Provincial Assembly with a 13-gun salute fired by the Victoria Battery of Garrison Artillery, antecedent of the present 5th (British Columbia) Field Artillery Regiment, RCA.

In 1887 the old earthworks at Fort Macaulay were dismantled and new six-inch disappearing guns were installed. Under each huge cannon that could pivot 360 degrees was a pressure cylinder. Soldiers would pump the cylinder and the cannon would rise from its circular base to peek over the hill. When fired, the 100-pound shell ripped down the 22-footlong barrel and the force would recoil the gun back down into the pit. In its day, this equipment was considered quite sophisticated!

Construction of Fort Macaulay began in 1894 with the laying out and building of the earth and concrete fort by Sappers of the Royal Engineers, 18th Company, Halifax, Nova Scotia. The date, 1895, on the face of the tunnel indicates the year of completion.

At one time, a seven-foot picket fence was built around the fort to protect the trenches. It was eventually replaced by barbed wire. The star-shape of Fort Macaulay similar to the Citadel in Halifax and in Quebec City is still visible from the air.



In 1906 Canada assumed all responsibility for the defence establishments in Esquimalt. The guns were manned during both World Wars and again, never fired in anger. The Canadian government declared Fort Macaulay obsolete in 1957.

Federal works grants were obtained under the auspices of the Anglers' Association in 1985. At this time, the Township acquired leave to trespass on the Macaulay Point lands for recreational and historical purposes. Defined trails were developed, benches were installed and the infrastructure was made safer.

In 2017, through a Canada 150 Grant, interpretive signage was developed to tell the story of Fort Macaulay. An interpretive event is held annually near the end of May at this historic site.

#### **Heritage Homes near Macaulay Point**

1024 Munroe St., "Mountain View" built in 1894 by contractor George Mesher. The house was designed by architect John Gerhard Tiarks for Hans Olgilvie Price, a clerk in HM Naval Dockyard. Similar in design to 820 Dunsmuir St. (see Tour 1), an addition was added in 1965. Members of the Price family were connected with the house until 1953.

330 Kinver St., designed by architect Hubert Savage in 1935 for Mabel Ellen Carlos Dring. It was home for many years to Cecy Margaret Baldwin (1913-2009) described in her obituary as "Devoted botanist, intrepid adventurer, and ageless spirit" and her companion architect Robert Punderson.





**Macaulay Point Park** 



# **Esquimalt Facts**

- The area now known as Esquimalt has been inhabited by the Coast Salish for over 4,000 years.
- Esquimalt (pronounced Ess-KWY-malt) is an anglicized version of the First Nations word "es-whoy-malth," meaning place of gradually shoaling water.
- Year of incorporation: September 1, 1912.
- Esquimalt is home to about 18,000 residents living in over 8,300 dwellings.
- The municipality covers approximately 10 square kilometres (or 1,000 hectares).
- The highest point in Esquimalt is 71 metres (232 feet) at Highrock Park.
- Esquimalt has over 40 hectares of parkland, many of these

- parks overlooking waterways along the Strait of Juan de Fuca and the Gorge.
- There are over 30 parks, beaches and green spaces in the Township.
- The cairn on the top of Highrock Park was built in 1962 in celebration of Esquimalt's Golden Jubiliee.
- The western shoreline off present-day Esquimalt was used by the Royal Navy as early as 1837 and was designated Pacific Headquarters by Order-in-Council in 1865.
- The Japanese Gardens in Gorge Park were created by the Takata family on BC Electric property in 1907. They were designed by Isaburo Kishida, BC's pioneer Japanese landscape designer. The Township held an official re-opening ceremony of the Gardens in 2009 with members of the Japanese community.



Historic St. Paul's Historic Naval and Garrison Church on Esquimalt Road is a designated heritage building.



God's Acre Ceremony at Gorge Vale Golf Course is a veteran's cemetery administered by Veteran's Affairs Canada

Maypole Dance in Memorial Park c. 1920



Esquimalt's entry in the Victoria Day Parade during the Township's Golden Jubilee Celebrations in 1962.



Early aerial photograph of Work Point in Esquimalt.

# **Esquimalt Annual Events**

#### **January 1**

New Year's Day Levee

#### April

Esquimalt 5K and Kid's 1K

#### May

**Esquimalt Buccaneer Days** 

#### June - July

Memorial Park Music Fest

#### August

Esquimalt Arts Festival
Esquimalt Lantern Festival

#### September

Esquimalt RibFest

#### **December**

Celebration of Lights



Lantern Festival in Esquimalt

For a complete listing, go to Esquimalt/events

## Explore our past at Esquimalt Archives

#### **Esquimalt Archives:**

- Collects, preserves, and makes available to the public, archival material pertaining to Esquimalt from the earliest times to the present and within the current and historical boundaries of Esquimalt.
- Promotes public awareness and understanding of Esquimalt's rich heritage
- Records current events and acquires present day information.

The Archives also has a substantial online collection of some 3,600 images depicting Esquimalt people, buildings, events, ships, the military, modes of transportation, sports and landscapes. Call us at 250-412-8540 for hours and information.

esquimalt.ca/archives.



Esquimalt—spend an afternoon or the whole day; there is lots to discover in our seaside community.

Esquimalt's parks are gorgeous any time of year, but they truly shine as the seasons change. Visit the Japanese garden at Gorge Park for stunning colourful displays. If you're wandering the tall Douglas firs of Saxe Point, keep an eye out for barred owls and other wildlife. All our parks are enhanced with restoration work, so alongside lovely ornamental plants, you'll see salal, snowberry and other native species that help maintain our important biodiversity.

Esquimalt loves local, and the community boasts several unique restaurants with cuisines from around the world. There are also local breweries where you can stay for a pint or simply fill your growler to take to your next adventure, conveniently located just off the E&N trail. Enjoy the festive atmosphere of the award-winning Esquimalt Farmers Market while you shop for food, soaps, coffee, wines and other locally-made goods.

From past to present, there is always lots to explore in Esquimalt.







esquimalt.ca/explore @esquimaltBC 250-414-7100